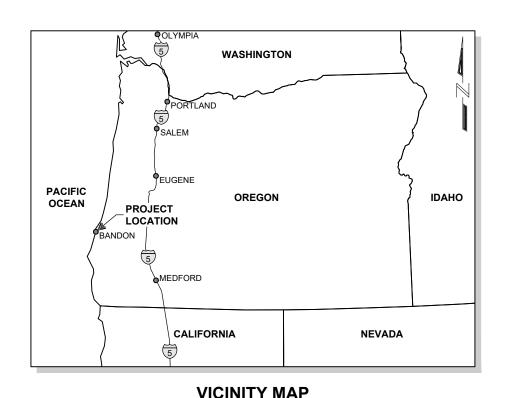
PORT OF BANDON **BANDON MARINA REDEVELOPMENT**



NOT TO SCALE



LOCATION MAP NOT TO SCALE

SHEET INDEX

- 1 TITLE SHEET AND SHEET INDEX
- 2 EXISTING CONDITIONS
- 3 DEMOLITION PLAN
- 4 PROPOSED FLOAT LAYOUT
- 5 PILE DETAILS
- 6 TYPICAL FLOAT SECTIONS
- 7 ALTERNATE HDPE FLOAT SECTIONS
- **8 GANGWAY DETAILS**
- 9 PROPOSED WATER UTILITY PLAN
- 10 ELECTRICAL SERVICE PLAN

PROJECT INFORMATION

MEAN HIGHER HIGH WATER (MHHW): 7.10' MEAN HIGH WATER (MHW): 6.38 MEAN TIDE LEVEL (MTL): 3.77' MEAN LOW WATER (MLW): MEAN LOWER LOW WATER (MLLW): 0.00'

LATITUDE: 43° 7.2' N LONGITUDE: 124° 24.8' W

THIS DRAWING SET WAS CREATED AS AN ELECTRONIC DOCUMENT. IF THE ELECTRONIC DOCUMENT DOES NOT NCLUDE A VERIFIABLE DIGITAL SIGNATURE IN THE BOX ABOVE, PLEASE CONTACT THE ENGINEER OF RECORD FOR THE ORIGINAL CERTIFIED ELECTRONIC DOCUMEN

30% LEVEL PRELIMINARY PLANS (REV.2)

ENGINEERS, INC.



3240 Eastlake Avenue E. Seattle, Washington 98102 P: 206.624.1387 www.pndengineers.com


ND ENGINEERS, INC. IS NOT RESPONSIBLE FOR SAFETY PROGRAMS, METHODS O ROCEDURES OF OPERATION, OR THE CONSTRUCTION OF THE DESIGN SHOWN C HESE DRAWINGS. WHERE SPECIFICATIONS ARE GENERAL OR NOT CALLED OUT, THE


SE ON THIS PROJECT ONLY AND ARE NOT INTENDED FOR REUSE WITHOUT WRITTI PPROVAL FROM PND. DRAWINGS ARE ALSO NOT TO BE USED IN ANY MANNER TH. YOULD CONSTITUTE A DETRIMENT DIRECTLY OR INDIRECTLY TO PN


PORT OF BANDON **BANDON MARINA REDEVELOPMENT**

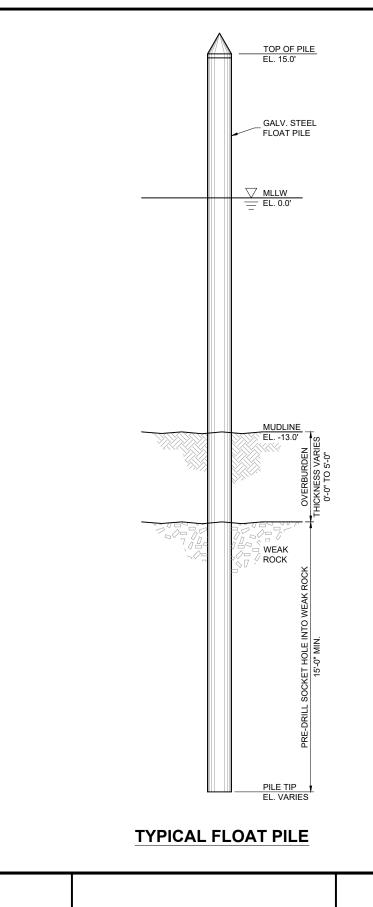
TITLE SHEET AND SHEET INDEX

DESIGNED BY OCTOBER 202









PILE SCHEDULE FLOAT PILE SIZE THICKNESS PILE COUNT Α 16"Ø 0.500" В 16"Ø 0.500" 19 С 15 16"Ø 0.500" 2 D 16"Ø 0.500" 16"Ø 0.500" 5 TOTAL 48

REVISIONS **PORT OF BANDON BANDON MARINA REDEVELOPMENT**

REV DATE

PND ENGINEERS, INC. IS NOT RESPONSIBLE FOR SAFETY PROGRAMS, METHODS OR PROCEDURES OF OPERATION, OR THE CONSTRUCTION OF THE DESIGN SHOWN ON THESE DRAWINGS. WHERE SPECIFICATIONS ARE GENERAL OR NOT CALLED OUT, THE SPECIFICATIONS SHALL CONFORM TO STANDARDS OF INDUSTRY. DRAWINGS ARE FOR USE ON THIS PROJECT ONLY AND ARE NOT INTENDED FOR REUSE WITHOUT WRITTEN APPROVAL FROM PND. DRAWINGS ARE ALSO NOT TO BE USED IN ANY MANNER THAT WOULD CONSTITUTE A DETRIMENT DIRECTLY OR INDIRECTLY TO PND. DESIGNED BY:

PILE DETAILS

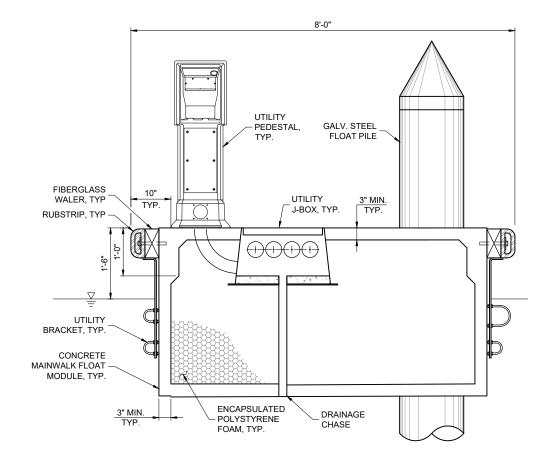
30% LEVEL PRELIMINARY PLANS (REV.2)

5 of 9

RJ PROJECT NO: 194022 WL DRAWN BY: DATE: OCTOBER 2022

ENGINEERS, INC.

3240 Eastlake Avenue E Seattle, Washington 98102 P: 206.624.1387 www.pndengineers.com



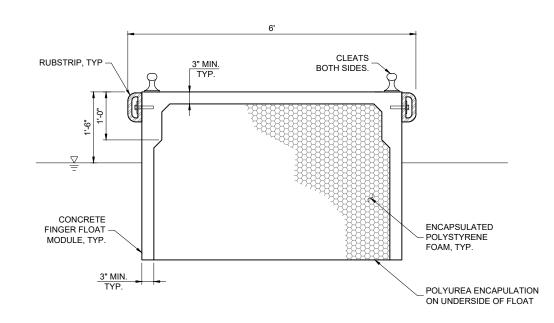
FLOAT C
CONCRETE SECTION
BREAKWATER

3240 Eastlake Avenue E Seattle, Washington 98102

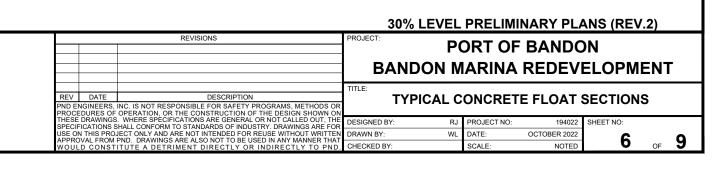
www.pndengineers.com

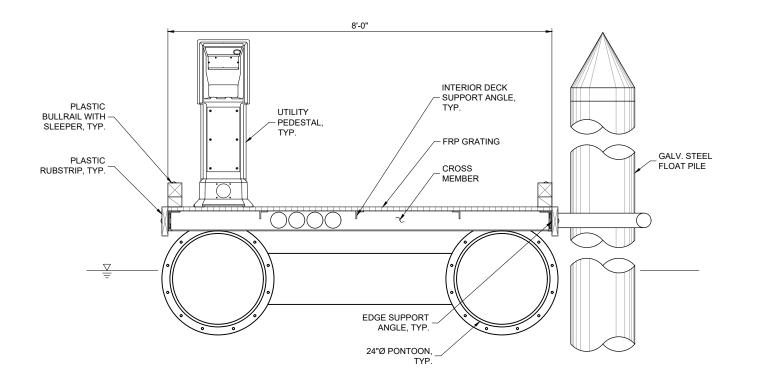
P: 206.624.1387

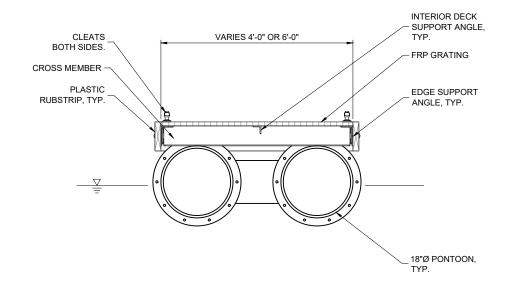
ENGINEERS, INC.



FLOAT C FINGER FLOAT CONCRETE SECTION







MAINWALK FLOAT HDPE SECTION

3240 Eastlake Avenue E Seattle, Washington 98102

www.pndengineers.com

P: 206.624.1387

ENGINEERS, INC.

FINGER FLOAT HDPE SECTION

